

Planning
Committee Meeting

19 December 2023



Items 3c and 3d

23/00712/FUL and 23/00713/LBC

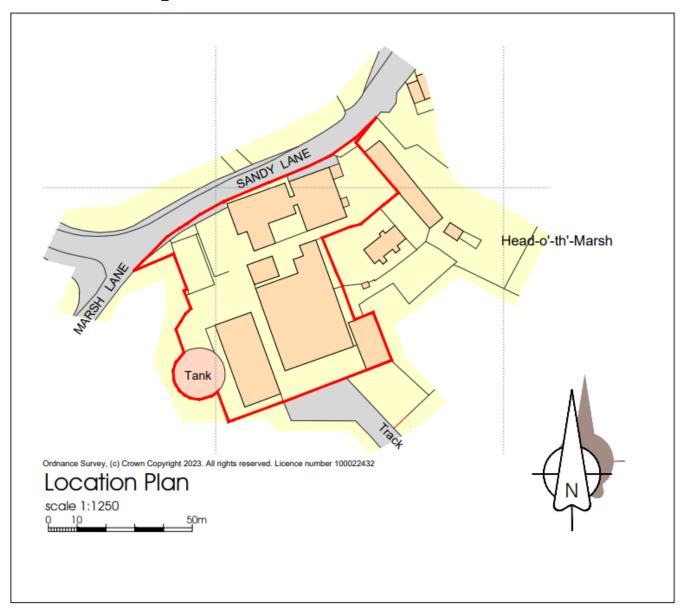
Head O'th Marsh Farm, Sandy Lane, Brindle, PR6 8PQ

Conversion of barn to form 4no. dwellings, erection of 3no. dwellings and detached car port (following demolition of 5no. existing buildings)

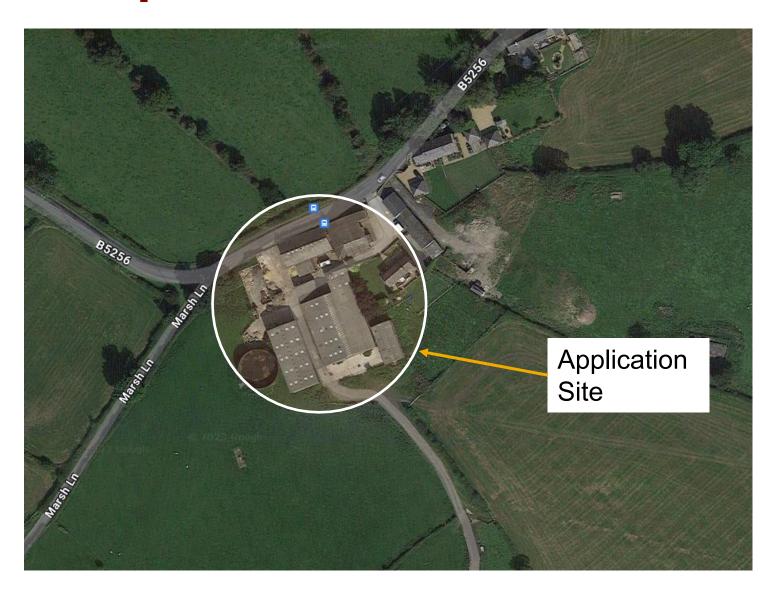
And;

Application for listed building consent for the conversion of barn to form 4no. Dwellings

Location plan



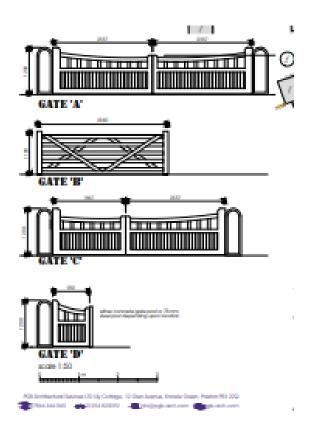
Aerial photo



Proposed Site Layout



Boundary Treatments

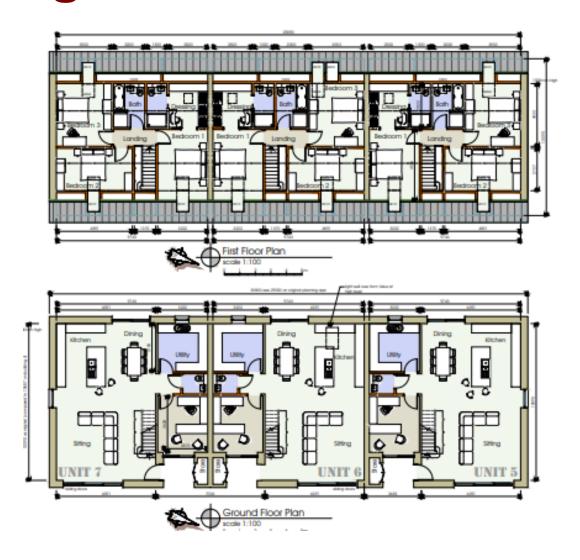




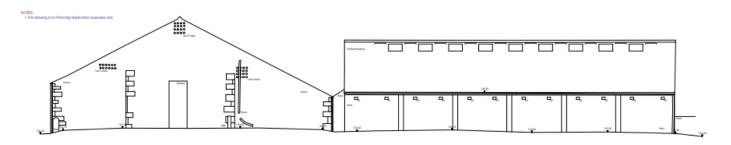
Proposed Elevations: New dwellings and car port

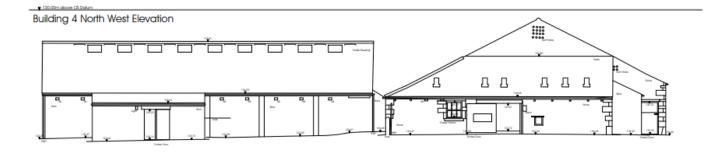


Proposed Floorplans: New Dwellings

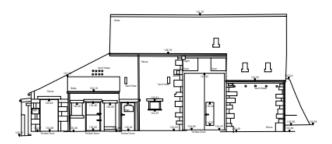


Existing Elevations: Building 4





Building 4 South East Elevation





T ISLANDING COLORDING

Building 4 North East Elevation

Building 4 South West Elevation

0 1 2 3 4 5

Residential Development of Head off Mash R & CJ Ormisher Existing Elevations Building 4 JOENO. 3361 DRAWING NO. 502 REMISON



Proposed Elevations: Building 4

NOTES: 1: This drawing is for Planning Application purposes only







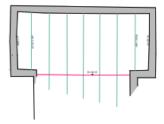
Building 4

Elevations

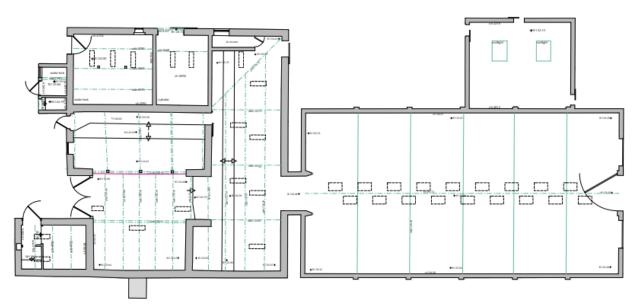


Existing Floorplans: Building 4

NOTES: 1: This drawing is for Planning Application purposes only



Building 4 First Floor Plan



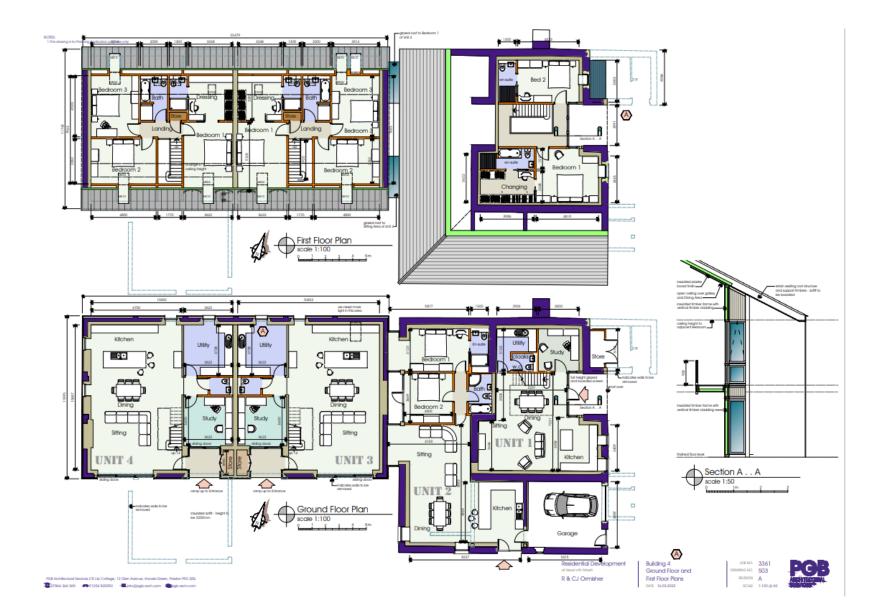


Building 4 Ground Floor Plan





Proposed Floorplans: Building 4



Site photo: View from Sandy Lane



Site photo: View towards side (east) elevation of building 4



Site photo



Site photo: South elevation of building 4



Site photo: Head O'th Marsh Farmhouse



Site photo: Buildings A and B to be demolished

